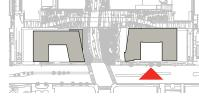




12' 1/8" = 1'-0"



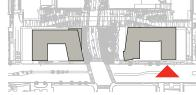
EAST BLDG (375) - FACADE DETAIL D - M STREET

SOUTHEAST + SOUTHWEST M STREET PARCELS





1/8" = 1'-0"



EAST BLDG (375) - FACADE DETAIL E - M STREET





EAST BLDG (375) - FACADE DETAIL F - EAST BLDG PLAZA



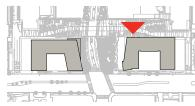


EAST BLDG (375) - FACADE DETAIL G - 4TH STREET



July 2, 2018







EAST BLDG (375) - FACADE DETAIL H - EAST BLDG PLAZA 375 & 425 M STREET SW



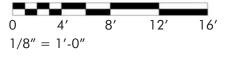


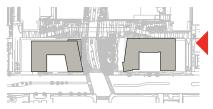
EAST BLDG (375) - FACADE DETAIL I - PRIVATE DRIVE

1/8" = 1'-0"



July 2, 2018









2. TOWER - MASONRY TYPE "A" 4. ALUMINUM WINDOW



5. MASONRY TYPE "B"




6. WATER TABLE - GRANITE BASE



375 & 425 M STREET SW

July 2, 2018






ELEVATION

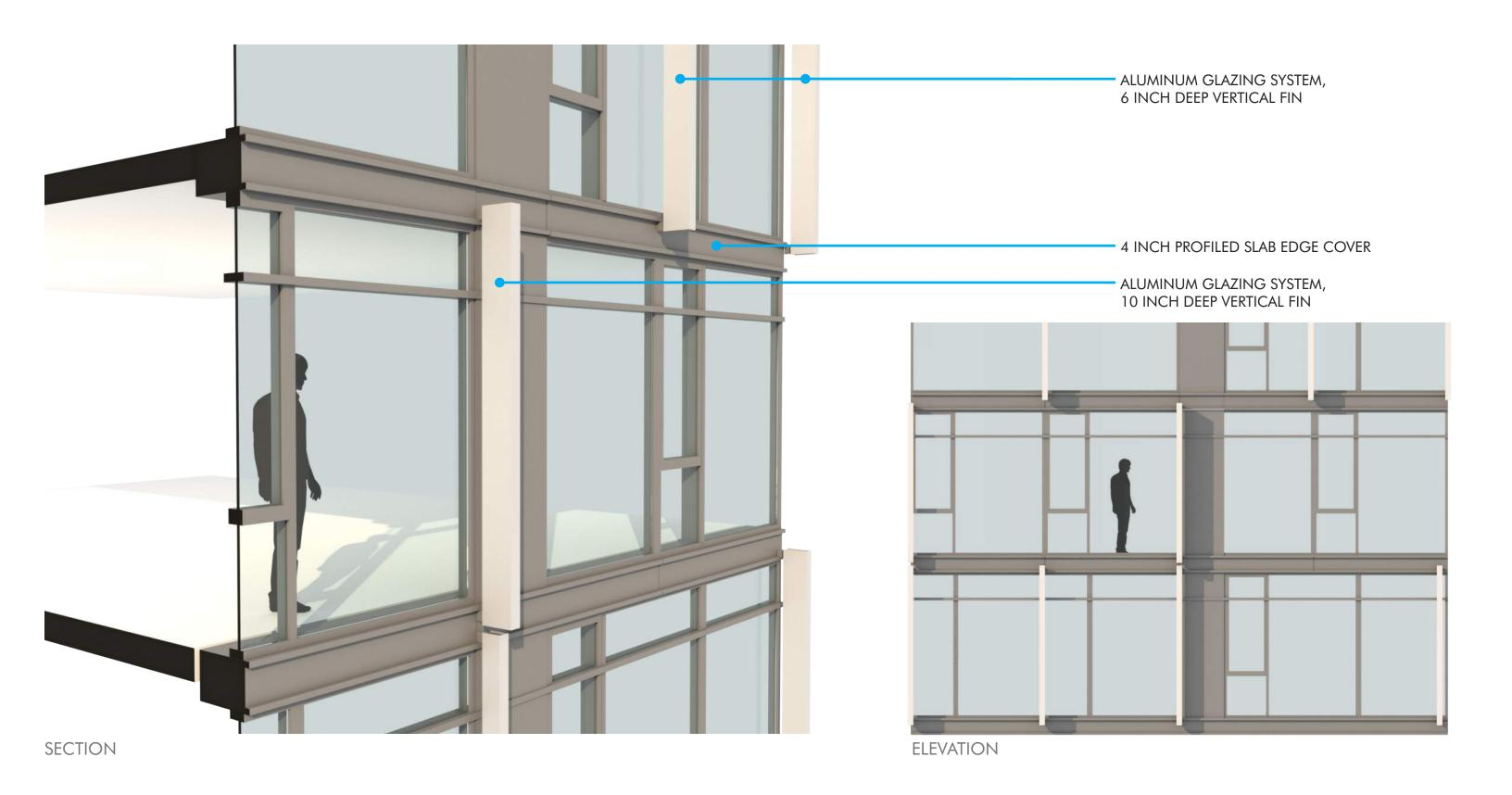






ELEVATION SECTION





July 2, 2018



375 & 425 M STREET SW

PAGE INTENTIONALLY LEFT BLANK

